Geospatial Information technologies and the challenges of urbanization: Perspectives from the World Bank

 Presented at the "Sustainable Cities and Human Settlements," Urbanization: Challenges and Solutions" session of the Third High Level Forum on UN Global Geospatial Information Management (UN-GGIM),
 Beijing, China, 22-24, 2014



#### • Jorge A. Muñoz

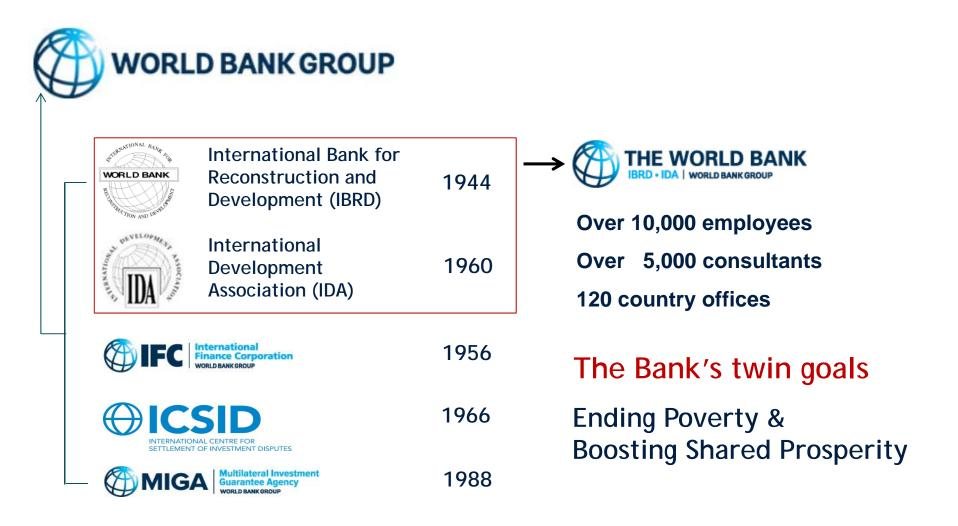
- Practice Manager
- Global Land, Rural and Geospatial Unit

## Contents

- 1. Re-organization of The World Bank Group
- 2. How The World Bank works with Client Countries
- Use of Geospatial Information Technologies in WB projects in Client Countries
  - Urbanization, land admin., multiple sectors
- 4. Public Dissemination and Awareness



# 1. The World Bank Group



Part of the United Nations (UN) System

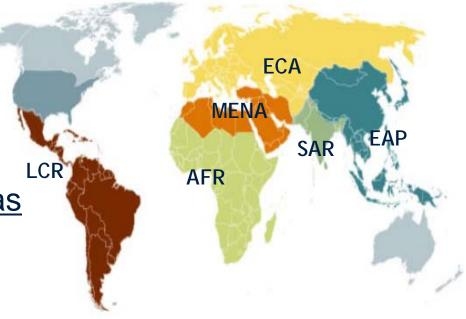


# How The World Bank is organized

- <u>Six Regional VPs</u> (AFR, EAP, ECA, LCR, MENA, SAR)
  - Country Management Units with Country Director
- <u>14 Global Practices &</u>
  <u>5 Cross Cutting Solution Areas</u>
  - Technical content of projects
  - Several units led by Practice Managers

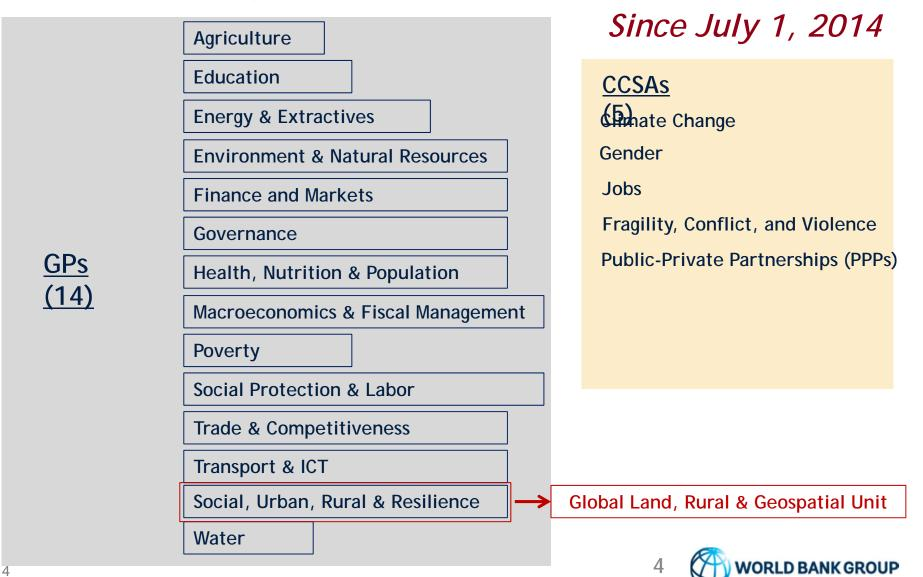
#### Corporate Departments

Office of the Chief Economist: Research, Development Data ICT Department (GIS expertise)





## Global Practices (GPs) and Cross-cutting Solution Areas (CCSAs)




### 2. How The World Bank works with Client Countries

Investment projects



- Policy Advice and Technical Assistance
- > International Partnerships
- Global Research and Standards
- Training and Capacity Building







# *3. Use of Geospatial Information Technologies in WB projects*

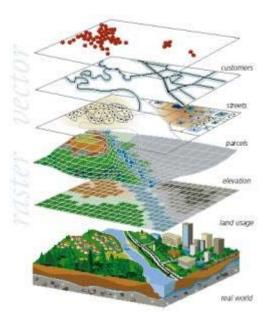
Provide great opportunities to accelerate development and address global, national and local challenges, but "Geospatial" is not just more sophisticated maps...it requires

Paradigm shift:

From ... seeing flat maps



To... Understanding issues in multiple dimensions





## ... and use of multiple tools



Aerial and satellite imagery



Indoor positioning



So, Bank assists countries in ...

3D/4D visualization

- Developing legal and policy frameworks
- Building institutional capacities and skills training
- Developing and meeting standards
- Sharing good experiences across countries



# ... in partnerships with...



... and civil society, private sector, academia

To leverage our global, multi-sector expertise through multiple financing instruments





# Urbanization...

... is happening at an unprecedented rate in human history. Urban growth challenging the ability of cities to deliver the jobs, services, infrastructure, and security that residents need.

Common challenges of using geospatial data:

- Changing technologies and exponential grown of data
- Building institutional capacities, training
- Ensuring consistency of standards and agency cooperation
- Managing Trade-offs... Open access / reliability / authority / outsourcing / funding





# But there are also unique challenges in urban contexts...


- > 3-D mapping (buildings)
- Registering horizontal properties (apartments), registering addresses
- Juxtaposition of private and public parcels and infrastructure in small areas
- Mapping underground infrastructure
- Frequent changes, dynamic updates (4-D mapping)

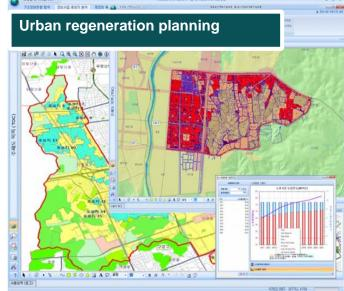


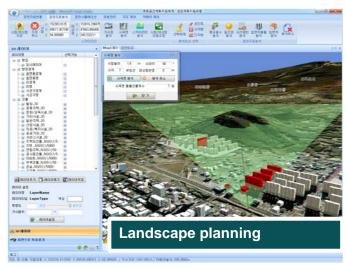




## Geospatial information technologies can help with ...

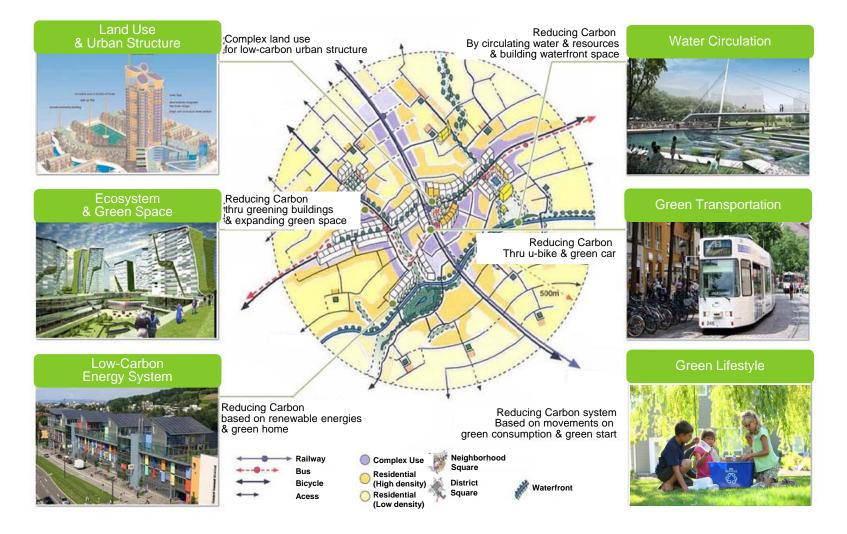








## Urbanization with Geospatial

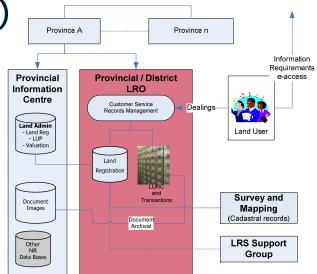




### **Other sectors – Land Administration Systems**

#### Vietnam (US\$ 100 mill, 2009-2015)

- Modernization of land registration system and improved service delivery
- ✓ Support for National Spatial Data Infrastructure (NSDI)
- ✓ Establishment of 63 one-stop shop local offices
- ✓ Field testing of FAO open source software







#### Spatial Data Infrastructure in Eastern Europe

- SDI legal/regulatory base: Croatia, Macedonia, Moldova, Russian Federation, Serbia and Turkey
- SDI coordination mechanisms: Albania, Croatia, Moldova, Serbia and Turkey
- SDI strategies: Croatia, Macedonia, Serbia and Turkey, Russia
- Geo-portals: Bosnia and Herzegovina, Bulgaria, Croatia, Latvia, Lithuania, Macedonia, Montenegro, Moldova, Serbia, Slovenia, Russian Federation, Turkey, Ukraine



Russian NSDI gateway, opened April 2012

More than 300,000 metadata



## e-Services in Russian Federation

Google play



#### Also available on Mobile devices



**Russian Public Cadastral** Map'(PCM) e-service

□ Over 15 million visits in 2013

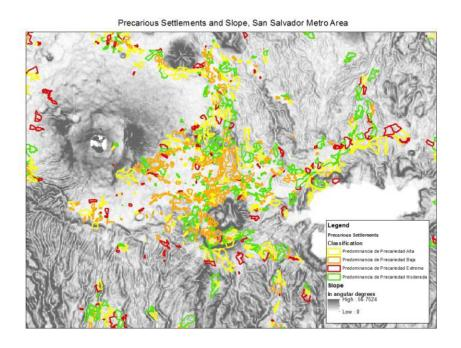
□ Over 25 million pages viewed in 2013

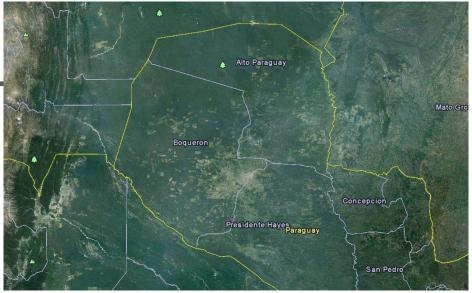
□ Average length of PCM visiting is 29 minutes



## Land sector assessments in Latin America

# Use geospatial data to assess urban expansion.





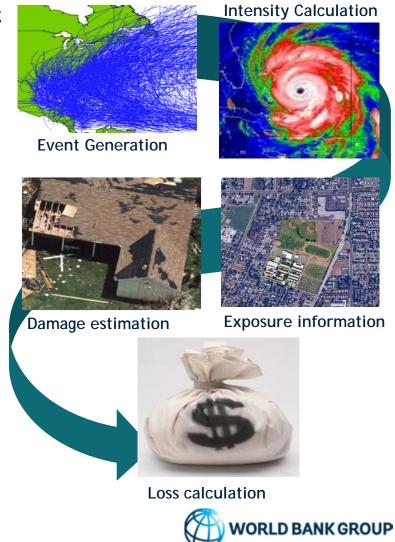
...or land use changes and deforestation



### Pacific Risk Management Initiative

Partnership WB / Asian Dev. Bank / SOPAC

- Provide the Pacific Island Countries with disaster risk modeling and assessment tools
- Largest collection of geo-referenced dataset
- Disaster Risk Planning
- Post-disaster damage assessment
- Public access to information
- Disaster Risk Financing





Wealth Accounting and the Valuation of Ecosystem Services

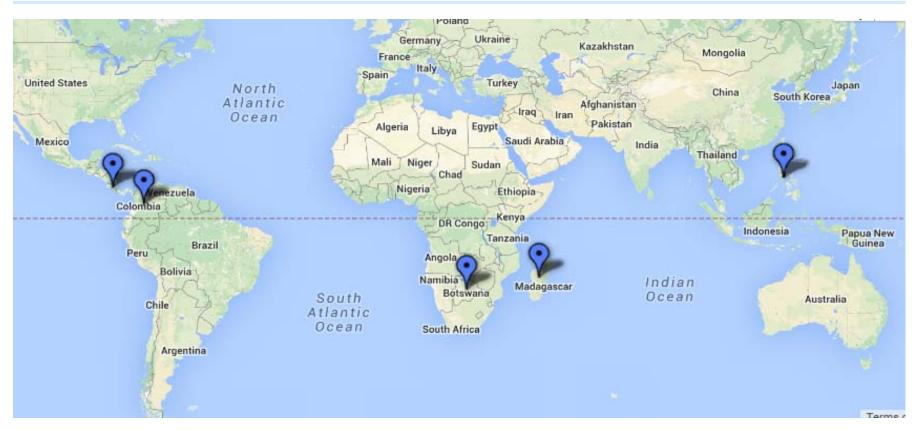
A global partnership to ensure that natural resources are mainstreamed in development planning and national economic accounts



In context of 2010 Convention on Biological Diversity meeting in Japan to implement Natural Capital Accounting (NCA)

Partnership with UNEP, UNDP, other UN agencies, national governments, NGOs and academic communities

# WAVES



Core implementing countries with WAVES:

- Botswana, Colombia, Costa Rica, Madagascar, Philippines, Guatemala, Indonesia and Rwanda



# Africa Billion Dollar Map


- Lack of knowledge about mineral potential
- Difficulty in getting best value for countries
- Reduce information asymmetry
- Considerable un-coordinated funding





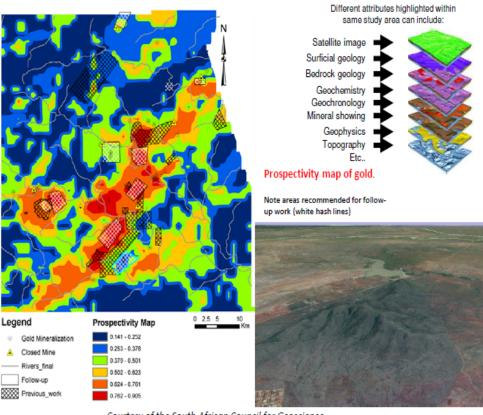
#### <u>African Mineral Geoscience Initiative</u> (AMGI)

- Provide public geo-data
- Improve value assessment
- Improve competitiveness and transparency in mining sector
- Maximize economic development impacts





## African Billion Dollar Map



Courtesy of the South African Council for Geoscience

Track-1: Scanning & geo-referencing with existing geodata

Track-2: Services & products with (geological) Satellite images (1:50,000 to 1:100,000)

**Capacity Building** 



## 4. Public Dissemination and Awareness

<u>Mapping for Results</u>: Locations of World Bank-financed projects to better monitor development impact, improve aid effectiveness, and enhance transparency and accountability

#### http://maps.worldbank.org/





# WB Climate Change Knowledge Portal



An online tool to comprehensive global and <sup>23</sup> country data related to climate change



# Thank you



## for more information, please visit <u>www.worldbank.org</u>

